

**WASHINGTON TP.
UNION COUNTY
1910**

WASHINGTON

1910

**WASHINGTON TP.
UNION COUNTY
1910**

UNION

To

ITEMIZED STATEMENTS
IN

- 16 day of
- 24 day of
- 25 day of
- 26 day of
- 27 day of
- 28 day of
- 29 day of
- 31 day of
- 1 day of
- 2 day of
- 3 day of
- 5 day of
- 7 day of
- 8 day of
- 9 day of
- 10 day of
- 12 day of
- 12 day of
- 16 day of
- 17 day of
- 21 day of
- 22 day of
- 23 day of
- 24 day of
- 25 day of
- 7 day of
- 8 day of
- 9 day of
- 10 day of
- 11 day of
- 12 day of
- 14 day of
- 12 day of
- 28 day of
- 31 day of
- 14 day of
- 1 day of
- 2 day of
- 3 day of
- 4 day of
- 6 day of
- 7 day of
- 8 day of
- 9 day of
- 10 day of
- 13 day of
- 14 day of
- 16 day of
- 17 day of
- 18 day of

Washington

APPRAISER'S ACCOUNT.

UNION COUNTY

To *J. W. Albert* Land Appraiser of *Washington Township* Dr.

ITEMIZED STATEMENT OF DAYS ACTUALLY EMPLOYED IN MAKING SAID APPRAISEMENT.	
16 day of <i>Jan. 1910</i>	20 day of <i>June</i>
24 day of	21 day of
25 day of	22 day of
26 day of	23 day of
27 day of	24 day of
28 day of	25 day of
29 day of	26 day of
31 day of	27 day of
1 day of <i>February</i>	28 day of
2 day of	29 day of
3 day of	30 day of
5 day of	11 day of
7 day of	day of
8 day of	day of <i>July</i>
9 day of	day of
10 day of	day of
11 day of	day of
12 day of	day of
16 day of	day of
17 day of	day of
21 day of	day of
22 day of	day of
23 day of	day of
24 day of	day of
25 day of	day of
7 day of <i>March</i>	day of
8 day of	day of
9 day of	day of
10 day of	day of
11 day of	day of
12 day of	day of
14 day of	day of
12 day of <i>Apr.</i>	day of
28 day of <i>May</i>	day of
31 day of	day of
14 day of <i>Apr.</i>	day of
1 day of <i>June</i>	day of
2 day of	day of
3 day of	day of
4 day of	day of
6 day of	day of
7 day of	day of
8 day of	day of
9 day of	day of
10 day of	day of
13 day of	day of
14 day of	day of
16 day of	day of
17 day of	day of
18 day of	day of

For services rendered in appraising the Real Estate of said Township, for the year 1910, occupying 60 days, between the 16th day of *January*, and the 29th day of *June*, at \$ *3.50* per day, \$ *210.00*.

And the said *J. W. Albert* being duly sworn, solemnly declares that the number of days herein stated, were necessarily occupied in the appraisement of said Township, and that this account is in all respects just and true.

(Signed) *William Albert* Appraiser.

Sworn to and subscribed before me, this *7th* day of *July*, 1910.
(Signed) *Harold D. Day* Deputy Auditor of said County.

The above account is hereby approved this *6th* day of *July*, 1910.

L. W. Cline
E. J. Jones
H. B. Holt } Commissioners, Union County, Ohio.

Received *July 9th*, 1910, of the Auditor of Union County, on order on the Treasurer of said County, for *Two Hundred Ten* Dollars and _____ Cents, in full of the above account.

(Signed) *William Albert* Appraiser.
\$ *210.00*

STATEMENT OF SURVEYS.

No. OF ORIGINAL SURVEY	Original Quantity	ORIGINAL PROPRIETORS	WATER COURSE	PAGE	No. OF ORIGINAL
7375	200	Squire Grant	Rush Creek.	6	1210
					1211
9893	528	M ^r J. B. Ransdale ^{and} J. Taylor.	Bokes Creek	2	1218
9894	1000	John Swan ^{and} James Taylor	Bokes Creek	2	1218
9895	1000	J. Wallace - J. Taylor ^{and} J. M ^r Pherson.	Bokes Creek.	4	1228
9896.	364	Thomas Scott.	Rush Creek	6	1228
9896.	100	James Fitzpatrick	Rush Creek.	6	1236
9897.	815	J. Taylor ^{and} R. Sayre ^{and} others.	Scioto River	7	
9897.	185	J. Taylor ^{and} N. Taliaferro	Scioto River.	7	1332
9915	959	W ^r ^{and} J. Tibbs ^{and} M. Vanderwall.	Bokes Creek.	2	1342
9916.	833	William Darks.	Rush Creek.	6	1374
9917.	400	Rowland Madison (Reps)	Rush Creek.	7	
9917	600	Same.	Same.	7	1463
9918.	666 ² / ₃	James Berwick.	Rush Creek.	8	
9960 ^{and} 10042.	2000	Michael Rudolph (Reps)	Rush Creek.	3	
10177	522	Abraham J. Williams	Rush Creek.	9	
10383.	200	Presley Davis (Reps)	Scioto River	9	
10938.	200	Richard Davis	Rush Creek	8	
10938.	200	Robert Dugan.	Rush Creek	8	
10938.	200	John Lipscomb.	Rush Creek	8	
10945	166	Robert Green.	Rush Creek	8	
10971.	2666 ² / ₃	George Winchester (Reps)	Rush Creek.	5	

STATEMENT OF SURVEYS.

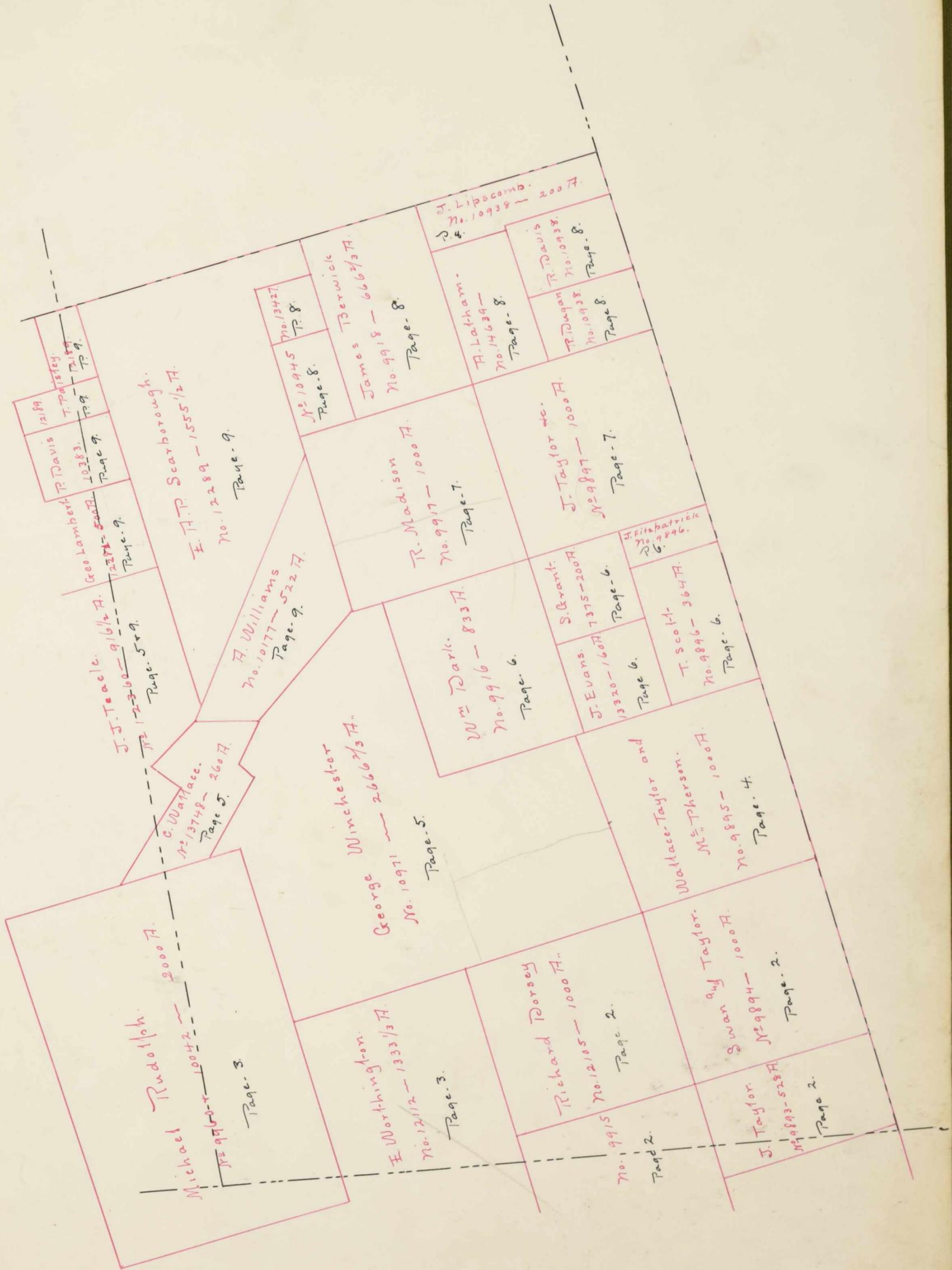
PAGE	No. OF ORIGINAL SURVEY	Original Quantity	ORIGINAL PROPRIETORS	WATER COURSE	PAGE
6	12105	1000	Richard Dorsey	Boker Creek.	2
	12112	1333 $\frac{1}{3}$	A. R. Worthington	Rush Creek.	3
2	12189	100	T. Paisley	Scioto River	9
2	12189	100	Same.	Same.	9
4	12281	500	George Lambert		
6	12289	1555 $\frac{1}{2}$	E. H. Scarborough.	Rush Creek.	9
6	12360	916 $\frac{1}{2}$	J. J. Treacle.	Rush Creek.	9
7					
7	13320.	160	J. Evans.		6
2	13427	89	James Galloway Jr.	Rush Creek.	8
6	13748	260	Badwallader Wallace	Rush Creek.	5
7					
7	14639.	130.	Allen Latham	Rush Creek.	8
8					
3					
9					
9					
8					
8					
8					
5					

Lambert P. Davis 12/19.
T. Paisley 12/19.
1883.



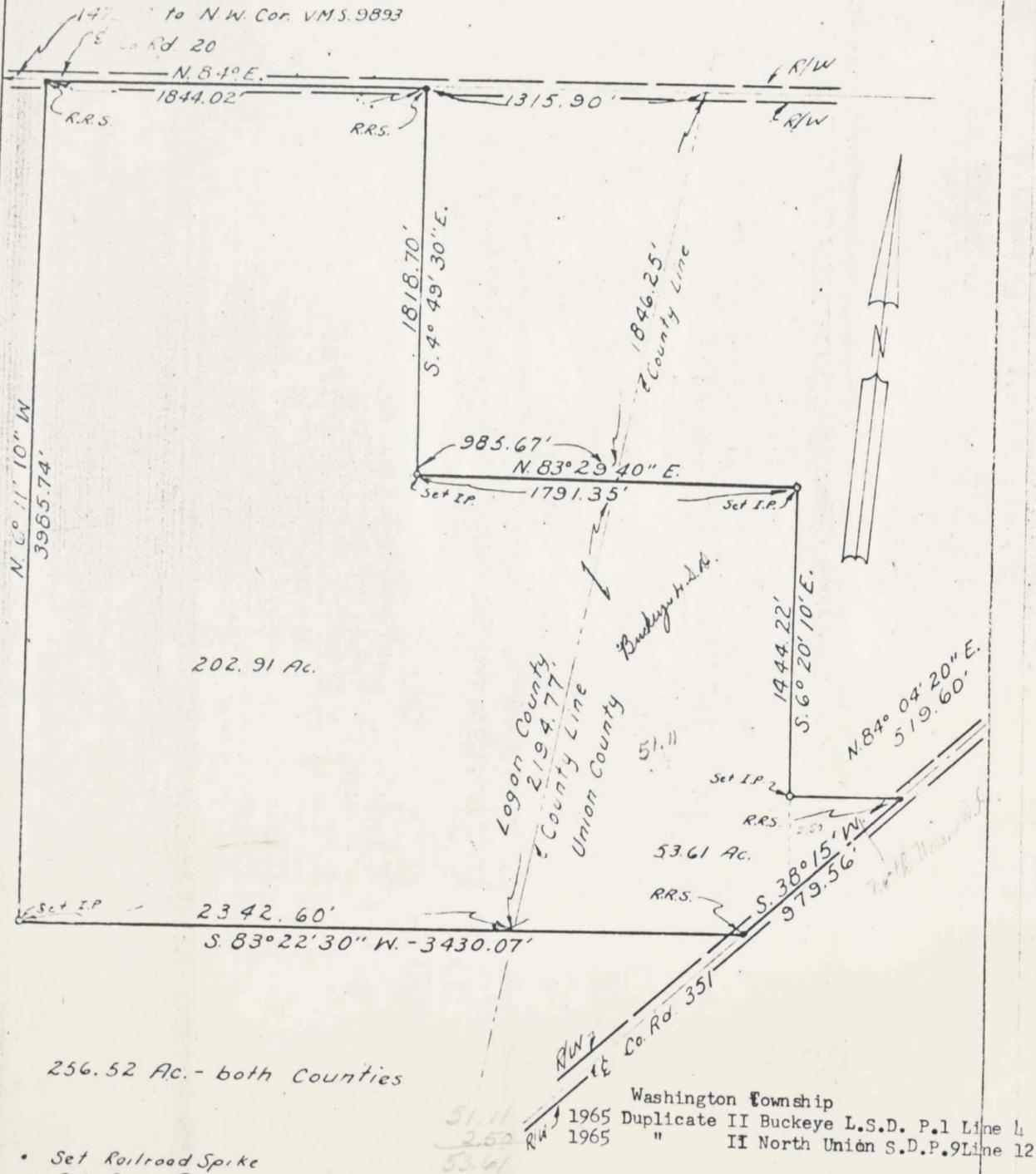
SURVEY No.

SCALE, 80 POLES TO AN INCH.



CONSULTING ENGINEERING — SURVEYING
14 E. WINTER STREET, DELAWARE, OHIO

PLAT OF SURVEY FOR *WASHINGTON* E.L. GROSE AND GLENNA M. GROSE to Billie Wingfield 4-8-66
BOKESCREEK TWP.-UNION COUNTY & WASHINGTON TWP.-LOGAN COUNTY
OHIO V.M.S. 9893 *By K. K. K. K.*
Scale 1" 600'



- Set Railroad Spike
- o Set Iron Pipe

We hereby certify that the above plat was prepared from an actual survey and to the best of our knowledge is correct.

Franklin S. Stultz
Registered Surveyor No. 4573

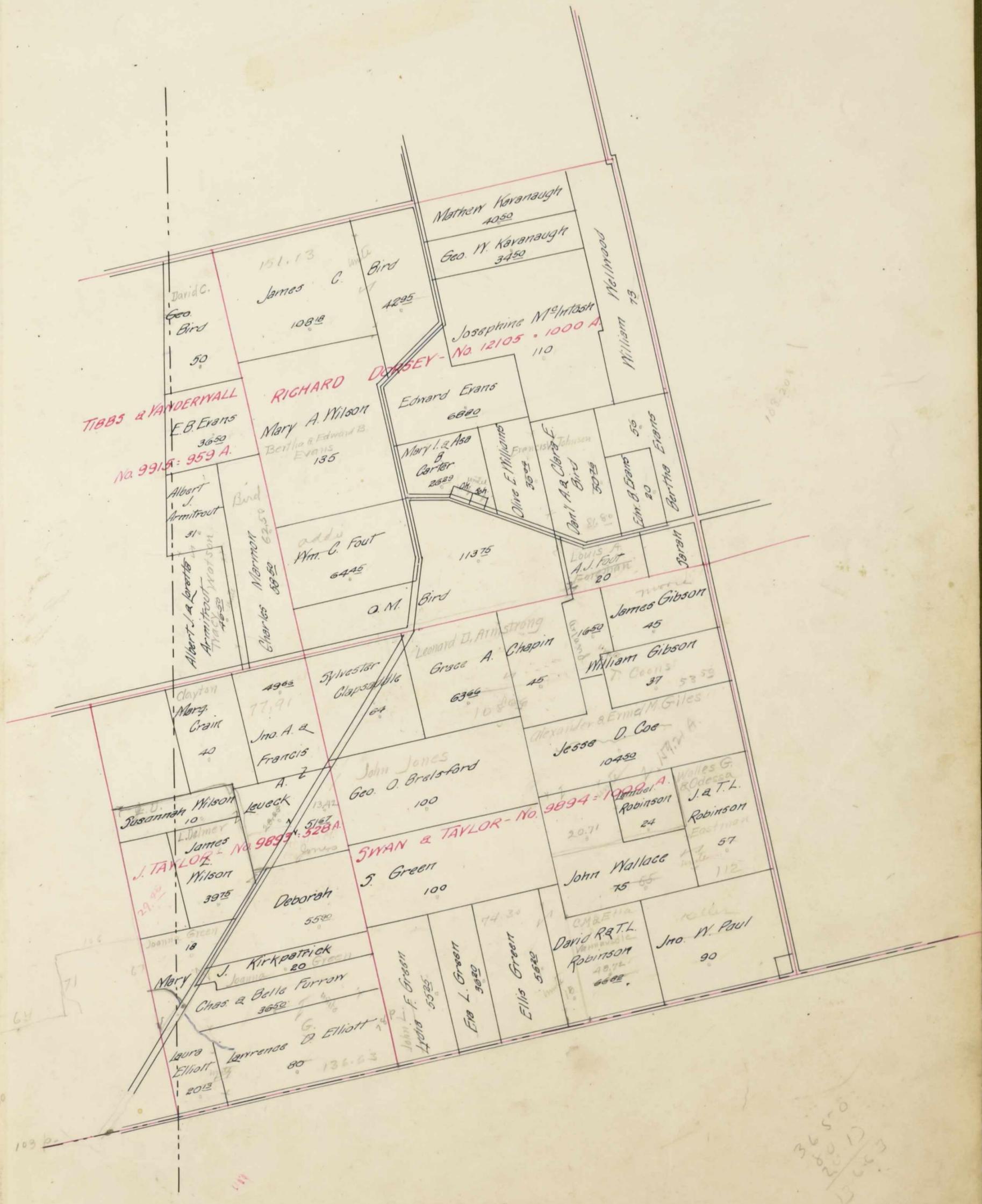
Date Mar. 28, 1966

TIBBS
No. 9



SURVEY No. 12105-9915-9893-9894.

SCALE, 80 POLES TO AN INCH.



Handwritten calculations in the bottom right corner:

$$\frac{3650}{100} = 36.50$$

$$\frac{100}{100} = 1.00$$

$$\frac{100}{100} = 1.00$$

2192

2587
152
3137
3187
-152

Francis Willia


Ros-

D. C. Bowler

SURVEY No. 9960 + 10042 - 12112.

SCALE, 80 POLES TO AN INCH.





SURVEY No. 9895

SCALE, 80 POLES TO AN INCH.



Jno. W. &
Lenie M.
Sullivan

50²⁵
11

C. A. Foreman
50

Jno. W. F.
50

Francis
50

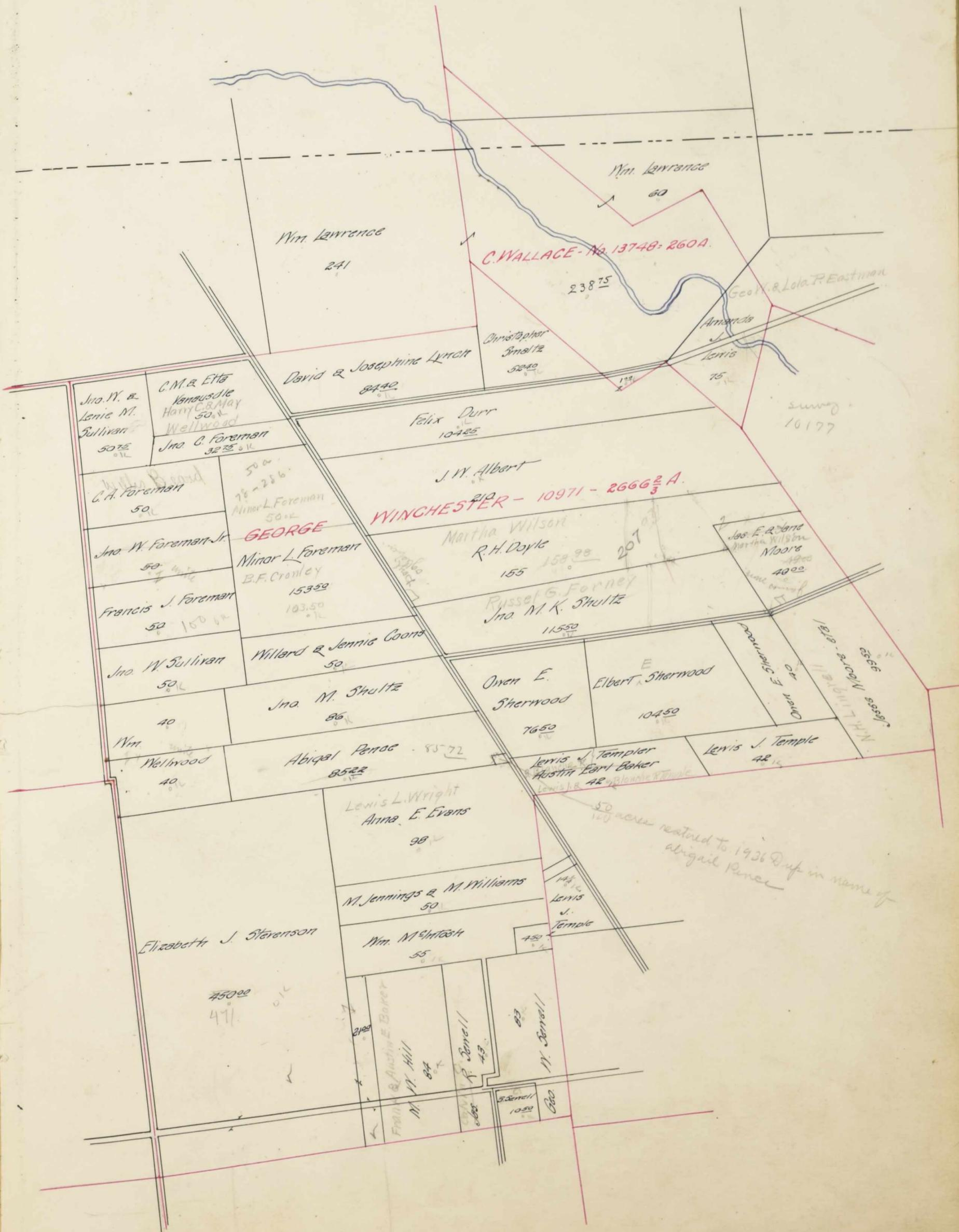
Jno. W.

Wm.
Wm.

Elia

SURVEY No. 13748-10971.

SCALE, 80 POLES TO AN INCH.

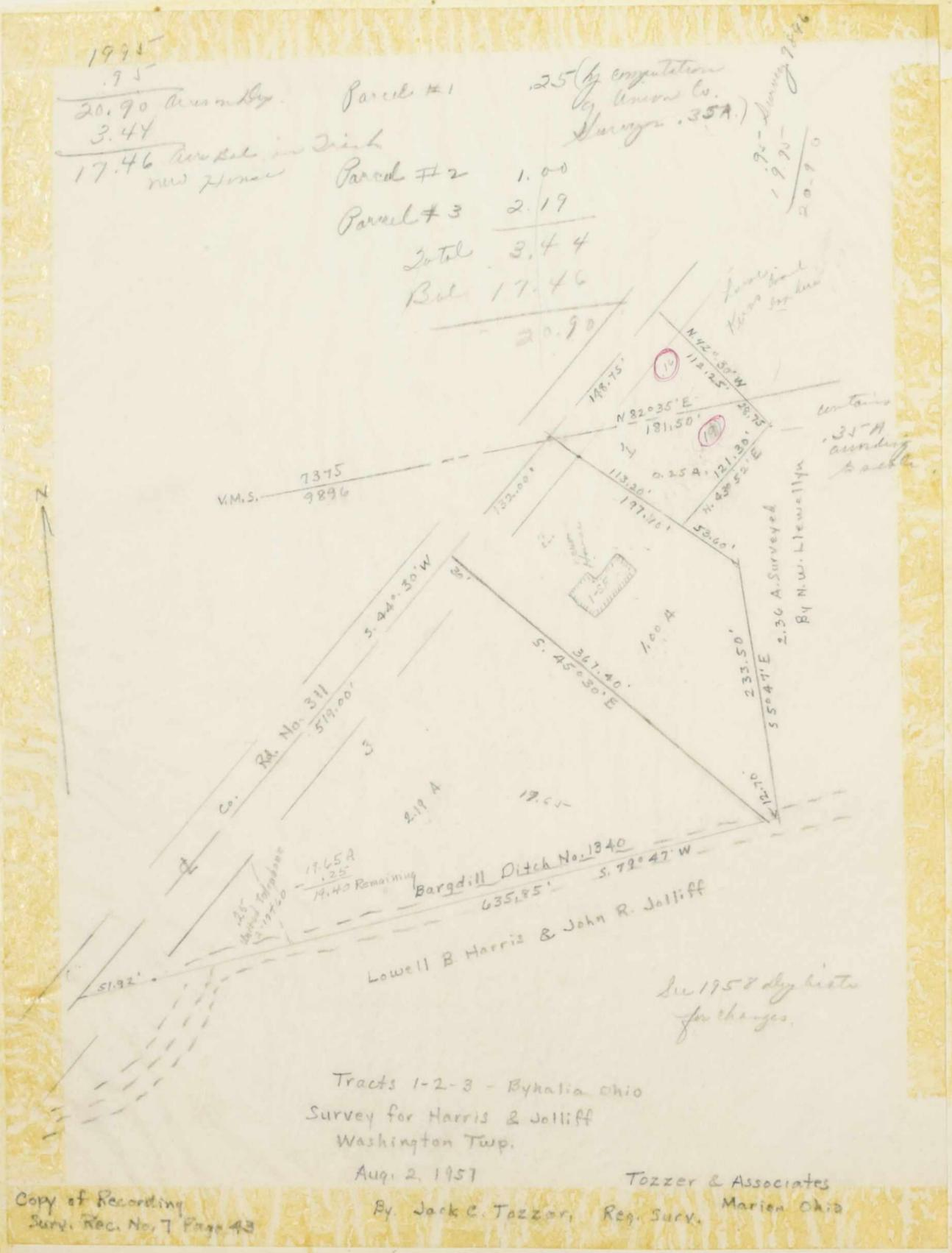


1994
 20.90
 3.44

Assembly
 17.46
 new house

Parcel #1 25 (by computation
 by Union Co.
 Survey .35A.)
 Parcel #2 1.00
 Parcel #3 2.19
 Total 3.44
 Bal 17.46

1990
 20.90



Copy of Recording
 Surv. Rec. No. 7 Page 43

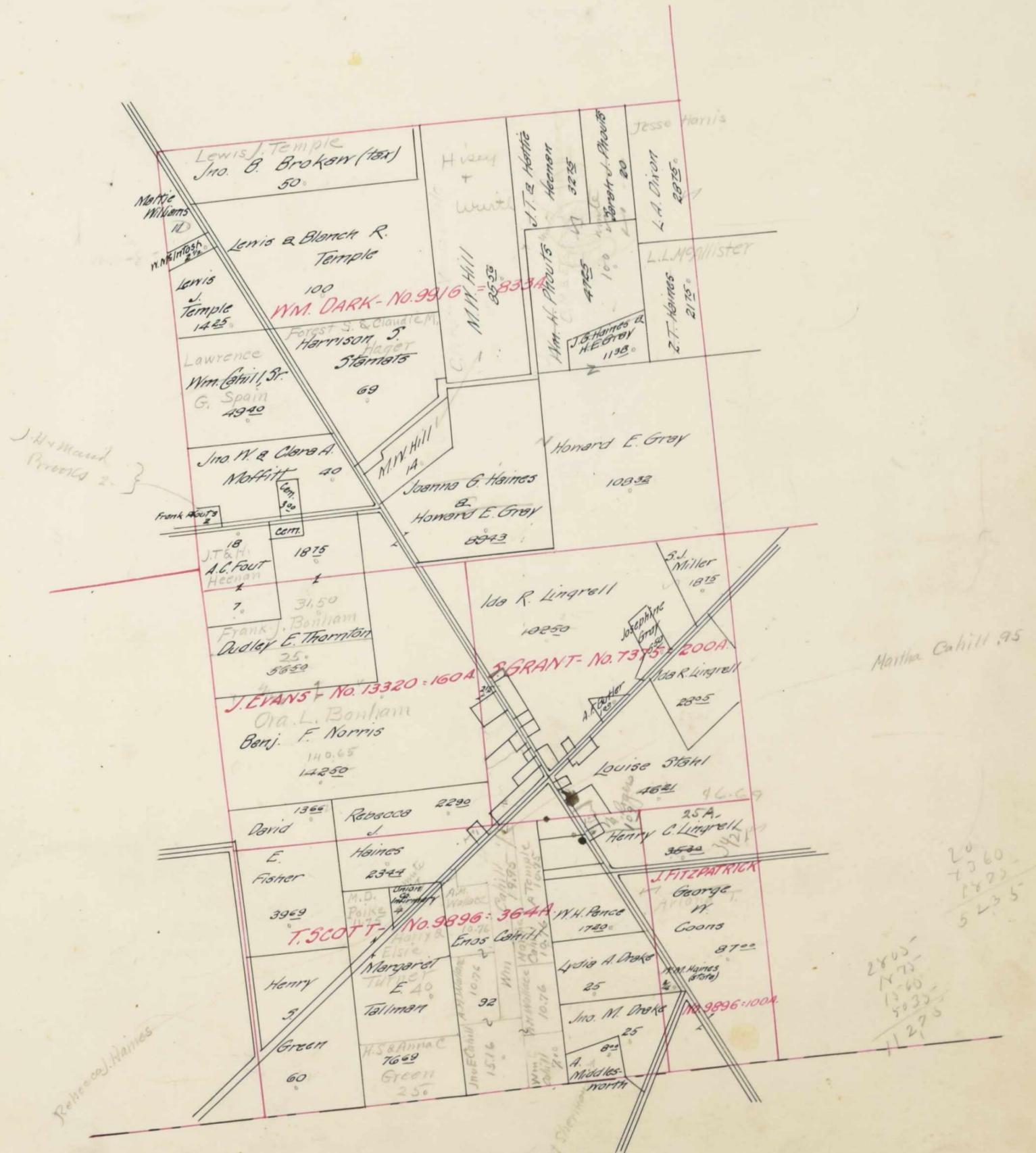
Tracts 1-2-3 - Byhalla Ohio
 Survey for Harris & Jolliff
 Washington Twp.
 Aug. 2, 1957
 Tozzer & Associates
 By Jack C. Tozzer, Reg. Surv. Marion Ohio

J.W. Ma
 Proceed

Re...

SURVEY No. 9916-13320-7375-9896-9896.

SCALE, 80 POLES TO AN INCH.



485. 1941
A. H. S. 2
L. S. 1941

SURVEY No. 9917-9917-9897-9897.

SCALE, 80 POLES TO AN INCH.



Telephone:
Tu 5-8248

JOHN CIRCLE
ENGINEER - SURVEYOR

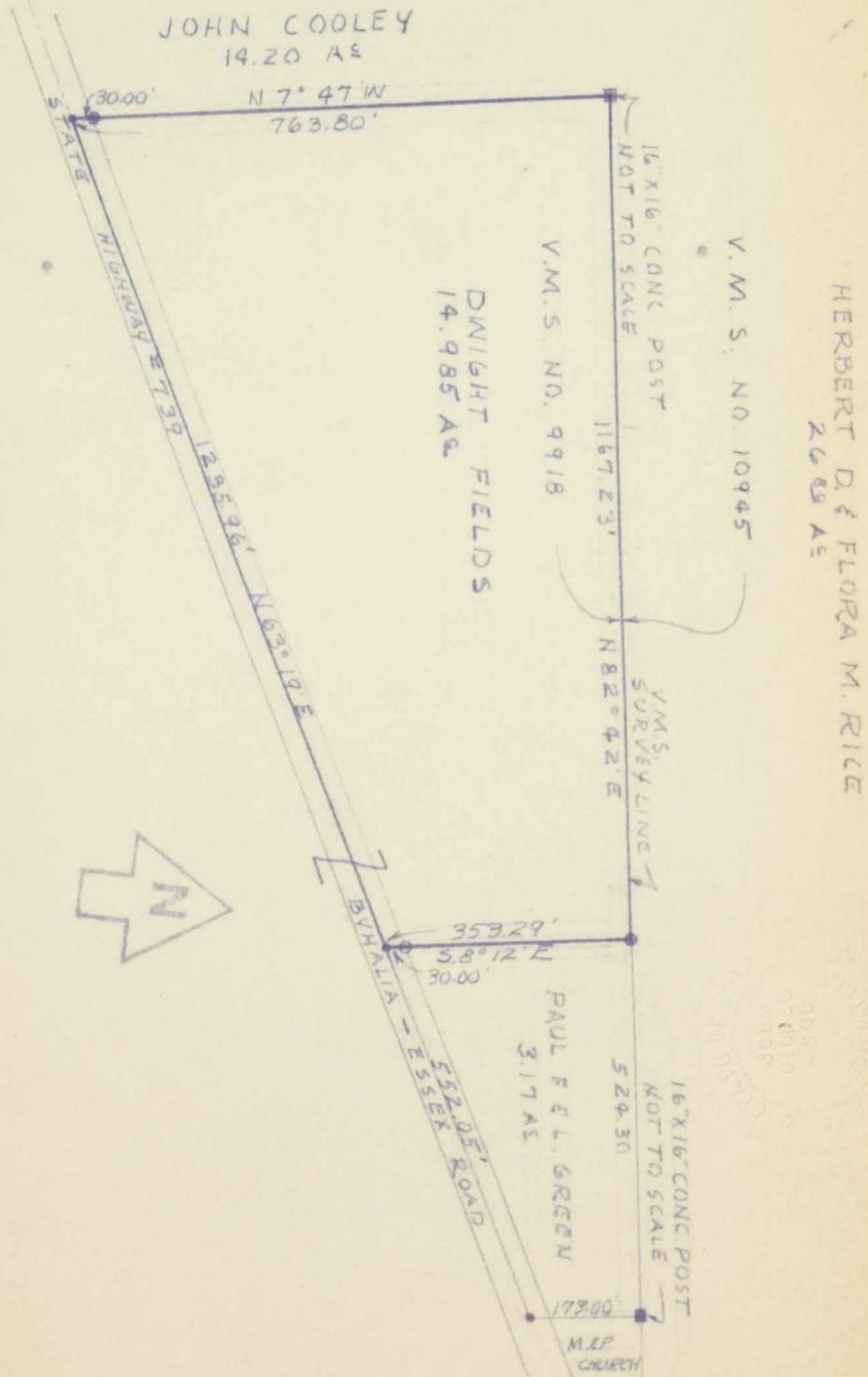
251 Loveman Avenue
Worthington, Ohio

Civil Engineer
Professional Surveyor

Reg. No. 19131
Reg. No. 4340

OWNER DWIGHT FIELDS Subdivision ACREAGE Deed _____ Page _____
ADDRESS R.F.D. 1
RICHWOOD, OHIO County UNION Lot No. _____ Plat _____ Page _____

WASHINGTON TOWNSHIP



To all parties interested in title to premises: I hereby certify that the foregoing drawing was prepared from an actual survey of the premises and shows the location of the boundaries

Drawn By John Circle Scale 1"=200' LEGEND: Exist. Iron Pin \circ New Iron Pin \bullet
Checked By John Circle Dwg. No. 1521 Date 2/24/60 JOHN CIRCLE, ENGINEER, SURVEYOR

Burroughs

R. & A. Smith

1.85
46

2.31



Benj. F. Norris
215

Trust

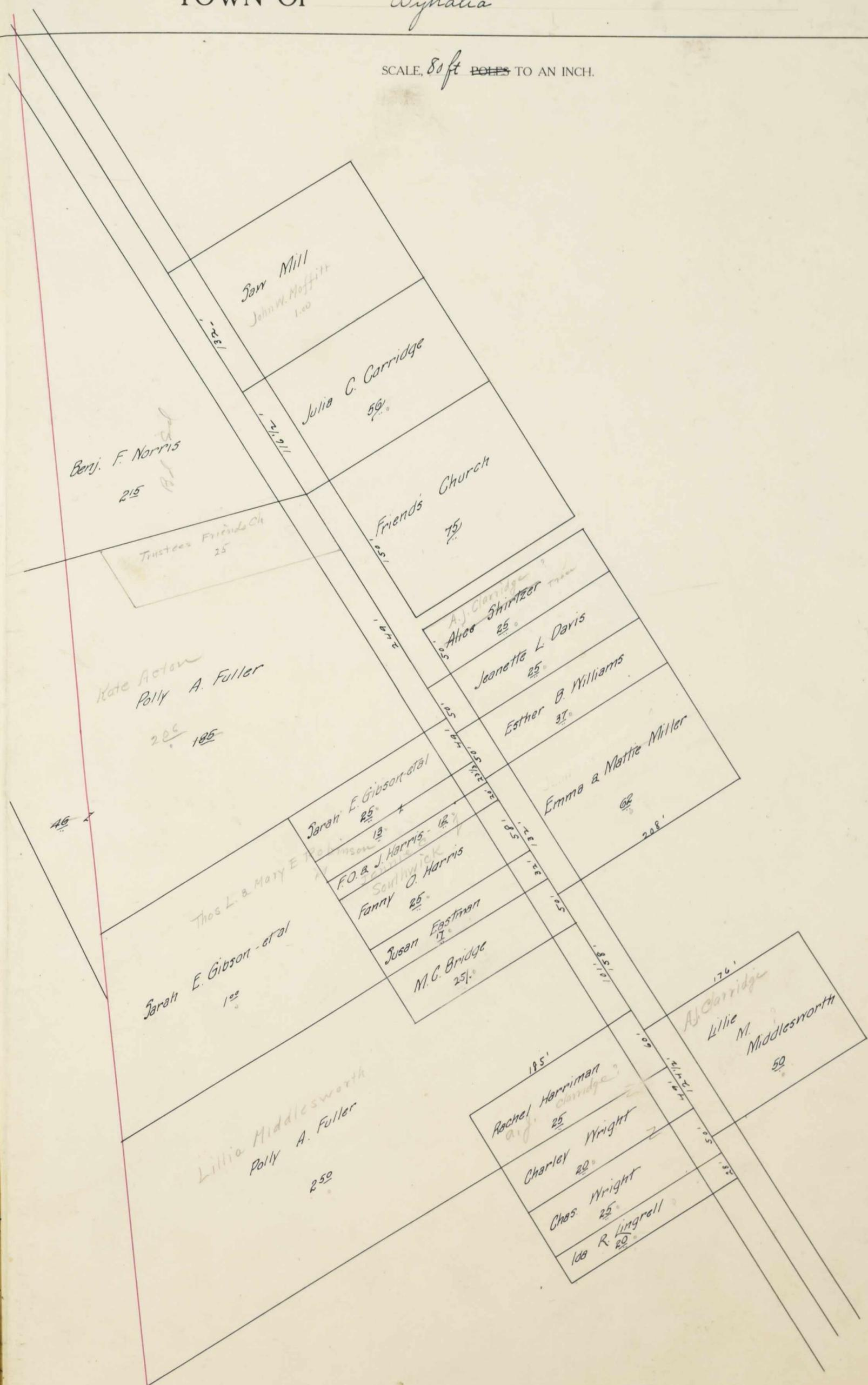
Kate Acton
Polly
205



46

Sarah

TOWN OF *Byhalia*

SCALE, 80 ft ~~POLES~~ TO AN INCH.



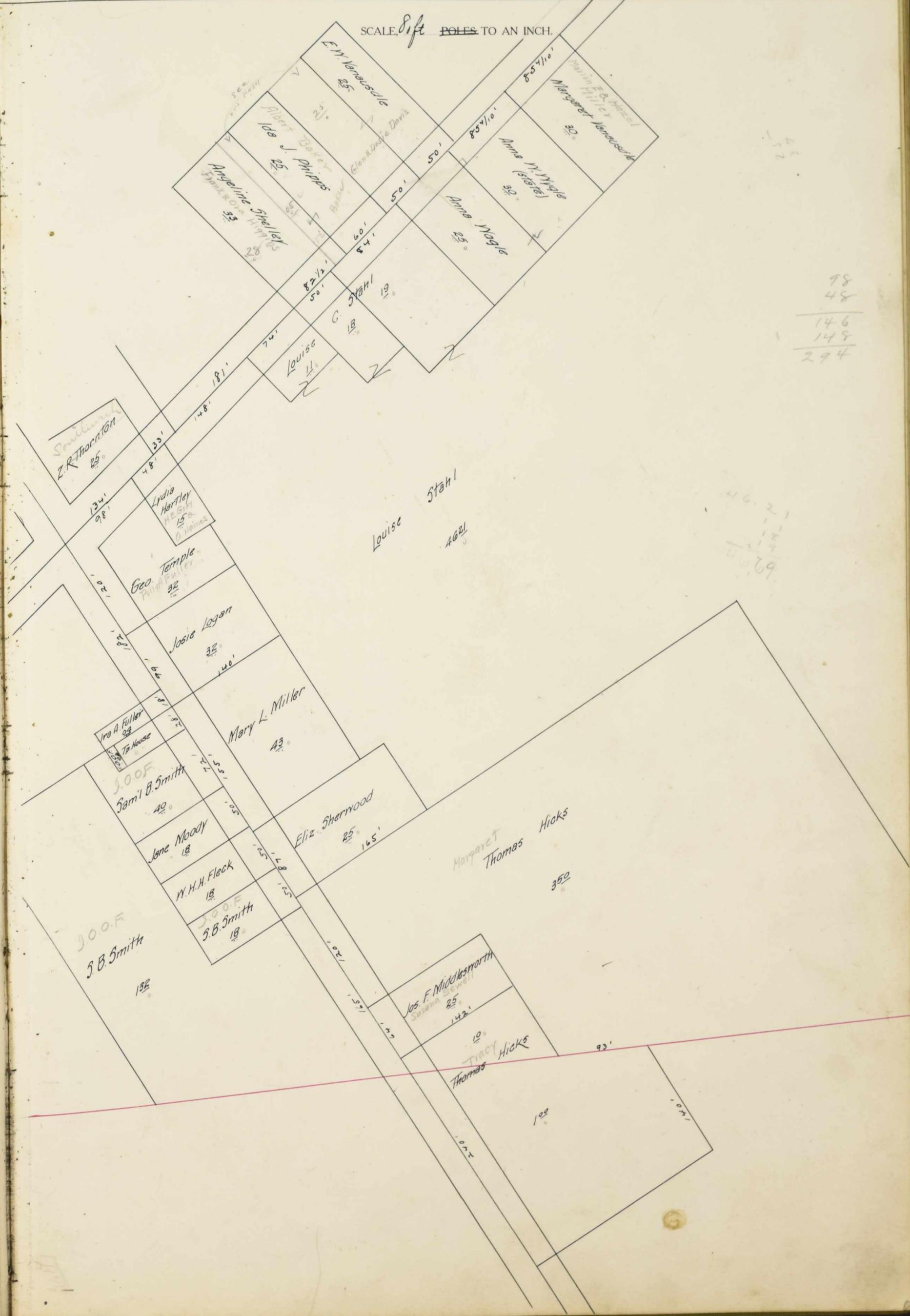




[Faint, illegible handwritten notes or sketches on the left page of the notebook.]

TOWN OF Byhalia

SCALE *8 ft* ~~POLES~~ TO AN INCH.



98
48
146
148
294

46.21
1.18
1.19
46.69

52
32
29

Esau R... + M. S. 577-5112A

107
12
15

127
10



160000
130688
 293200 .037

.38
160
 1400

160
.019
.037
.20
 .256

52
32 1/2
29 1/2

TOWN OF *Byhalia*

SCALE, 80 feet ~~POLES~~ TO AN INCH.



Ida R. Lingrell
405

Ida R. Lingrell
13

Elizabeth Moffitt
Ella Robinson
25

Ida R. Lingrell (tax)
25

Margaret L. Hicks
48

Tracy Hicks
20

Johnston & Smith
20

N.H. Lingrell (tax)
25

Sarah E. Gibson (tax)
12 1/2

Susannah Tallman
Jennie Graham
21

John B. Krouskop
100

Sam'l B. Smith
100.5

David Logan, Hrs.
135

M.E. Church
150

Earl A. Morris
125
Reuben D. & Victoria Peters

George D. Temple
118

Rebecca J. Holmes
17

W.A. Morris
25

J.O.C.F.

BYHALIA

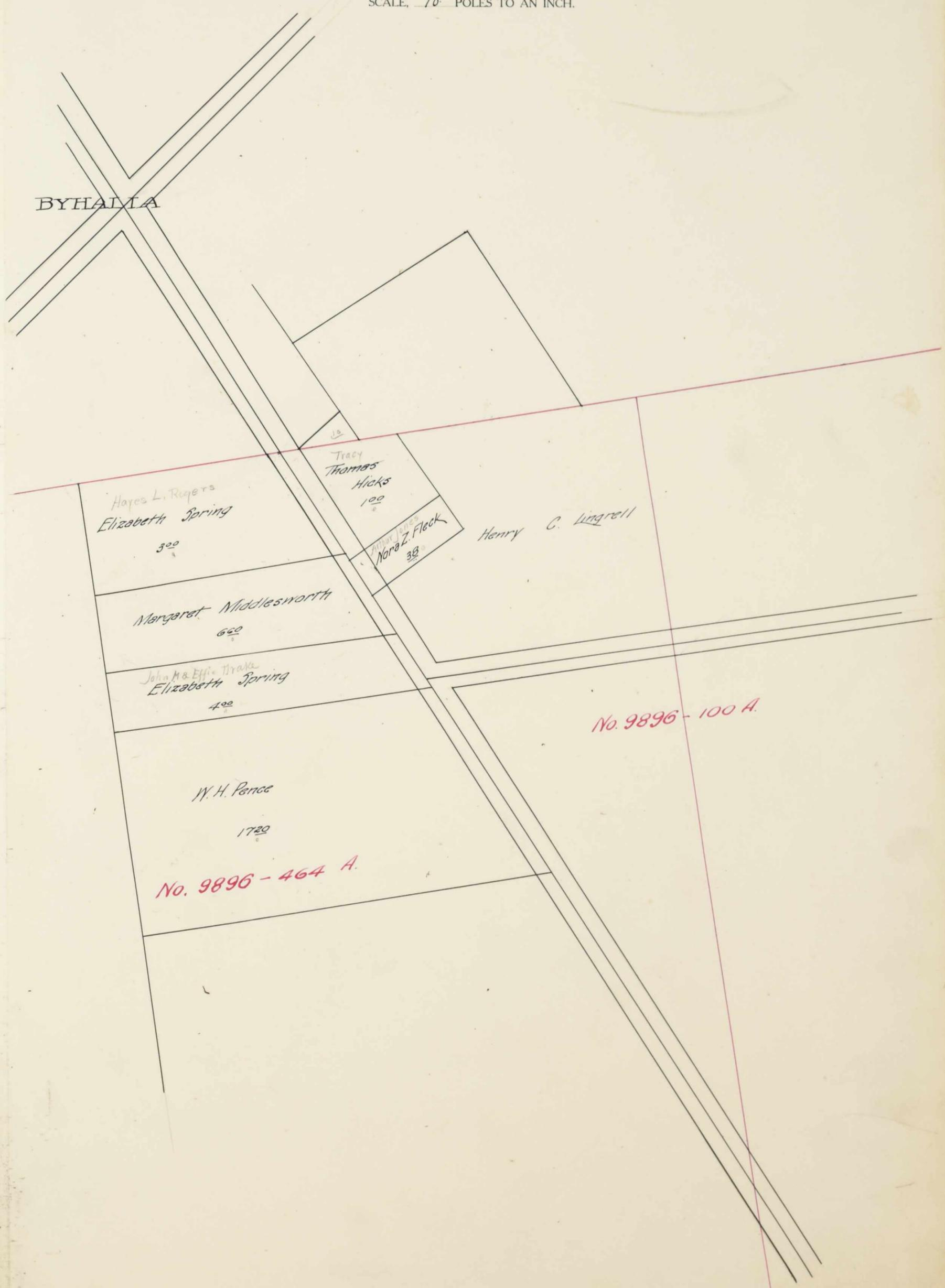
Hayes L
Elizabeth

Mer

Joh
E.

TOWN OF *Byhalia*

SCALE, 10 POLES TO AN INCH.



BYHALIA

Hayes L. Rogers
Elizabeth Spring
300

Tracy
Thomas
Hicks
100

Arthur Jones
Nora Z. Fleck
300

Henry C. Ungrell

Margaret Middlesworth
600

John M. & Effie Drake
Elizabeth Spring
400

W. H. Pence
1720

No. 9896 - 100 A.

No. 9896 - 464 A.

Assessment of Real Property in *Washington* Township,

Union County, Ohio, for the Year 1910.

IN WHOSE NAME ASSESSED	No. of Entry	No. ACRES LAND CLASSIFIED						TOTAL ACRES		Value per Acre Excluding Buildings		VALUE OF ALL BUILDINGS					Total Value Lands and Buildings		Changed by County Board of Equalization	
		Arable and Plow Land		Meadow and Pasture Land		Uncultivated and Wood Land		Acres	H.	Dolls.	Cts.	Dollars	Dollars	Dollars	Dollars	Dollars	Add	Deduct		
		Acres	H.	Acres	H.	Acres	H.												House	House
Fetm Kate	9917	29		43		3		75		45		3375	300		500	4175	335			
Fetm Wm	"			82		0		820		45		369				369	31			
Halfield F. G. J. F. Andrews	12112	9				5		14		44		616				616	64			
Hart J. W.	10971	86		74		50		2.0		43		9030	400		180	9610	900			
Alexander Geo. W.	12289	1		1				2		47		94	200			294	6			
Hepflells Edwin F.	"	16		22		12		50		45		2250	300		250	2800	230			
Herrinout Albert J. Loretta	9915	116		50				40		50		2000				2000	200			
Herrinout Albert J.	"	8				23		31		40		1240				1240	120			
Baker Geo. & Emma	12189	20		40				60		40		2400	400		300	3100	240			
Baker Andrew & Lorie M.	9918	26		20		4		50		45		2250	100			2350	230			
Beard F. W.	12360	29		21				50		42		2100	240		280	2620	210			
Buler Mary	12112	16		12		12		40		42		1680			700	1880	170			
Burn John D.	9917	30		17		20		50		42		2108			300	2408	212			
Bird Danil & Clara E.	12105	17		37		6		76		40		2030				2030	200			
Bird George	9918	20		15		15		50		40		2000	220			2220	200			
Bird James G.	12105	6		36		95		42		44		1890	300		240	2430	190			
Same	"	20				88		108		40		4327				4327	433			
Bird O. M.	"	30		40		75		43		44		5005	300		280	5585	505			
Bird Wm. & Nettie F.	9960	28		3				31		42		1302	450			1752	128			
Same	"	12		40		21		33		40		1336				1336	134			
Bisler Alfred F. (wife)	10938	11		5		4		20		45		900	300		350	1450	90			
Same	"	35		68				103		45		4635	250			4885	465			
Bisler Oral M.	"	31		58		11		100		45		4500	700		800	6000	450			
Blue Jacob	12289	5		7		4		95		42		712				712	68			
Blue Samantha	"	15						15		42		630				630	60			
Bodine Lydia F.	9960			33				33		40		1320			250	1570	130			
Brelsford Geo. O.	9894	45		25		30		100		42		4200				4200	420			
Bridge M. G.	7375			25				25				50	200			250	10			
Burkaw John B. (tax)	9916	46		4				50		42		2100				2100	210			
Burnside Nathan	13427	40		15		20		75		37		2406	150	150	220	2926	244			
Same	10945					26		80		30		804				804	86			
Burnside Saml G.	"	21		21		71		42		43		1837				1837	183			
Same	9918			14		20		44		44		625	400		200	1225	65			
Same	"			70				70		44		30				30	00			
Burnside Wm	10945	17		3				20		40		800	300			1100	80			
Butler Alice L.	7375	1						1		45		45				45	5			

711 90 6619636189 1735 75 72996 5410 150 4350 82906 7304

Total Value as Equalized by County Board	Deduct Value Roads	Balance	Changed by State Board		Total Dup. Value as Equalized	Plat Page	TRANSFERRED TO	DATE TRANSFERRED	DUP. OF WHAT YEAR					REMARKS							
			Added	Deduct					'09	'10	'11	'12	'13								
															Dollars	Acres	Dolls.	Dollars	Dollars	Dollars	Dollars
4510	90	40	44	4134	1700	6170	7	✓												County Board adds 10% to Lands	
400	75	34	335	140	500	7	✓														State Board adds 38% to total so produced
680		650	676	260	940	3	✓														
12510	85	37	9773	3980	14450	5	✓														
300	30	11	280	110	390	9	✓														C. E. Bonham. 3/25/10 177
3030	45	20	2780	1140	4150	9	✓														
2200	60	76	1477	820	1990	2	✓														
1360	10	7	1236	610	1860	2	✓														
3340	30	22	3310	260	4570	9	✓														H. F. Maule. 9/1/10 189
2580	90	44	2540	970	3510	8	✓														
2830	75	37	2780	1060	3860	9	✓														
2050	35	26	2010	760	2770	3	✓														
2620	85	36	2375	980	3560	7	✓														
2250	45	18	2012	840	3050	2	✓														
2420	35	14	2206	910	3310	2	✓														
2620	220	77	2332	960	3480	2	✓														
4760	90	36	4241	1790	6510	2	✓														
6090	300	140	5950	260	8210	2	✓														
1880	90	33	1744	700	2540	3	✓														
1470	220	90	1380	520	1900	3	✓														
1540	35	16	1434	580	2100	8	✓														
5350	265	114	4766	1990	7220	8	✓														H. J. Brown 3/31/10 189
6450	120	57	5741	2480	8820	8	✓														P. Schutze 4/24/10 189
780	35	11	761	290	1060	9	✓														P. Schutze 4/24/10 189
690	10	4	680	160	840	9	✓														
1700		1700	1570	650	2350	3	✓														
4620	05	7	4448	1730	6360	2	✓														
260		260	260	100	360	15	✓														
2310	45	17	2081	870	3160	6	✓														L. J. Temple. 4/9/10 189
3170	35	11	3050	1160	4210	8	✓														
890		890	890	340	1230	8	✓														
2020		2020	1837	770	2790	8	✓														
1290	40	15	1207	480	1750	8	✓														
30		30	30	10	40	8	✓														
1180	30	12	1088	440	1600	8	✓														
50	30	7	41	10	40	6	✓														

90210 1260 85250 33800 122750 278 1161 8142

Assessment of Real Property in *Washington* Township,

IN WHOSE NAME ASSESSED	No. of Entry	No. ACRES LAND CLASSIFIED						TOTAL ACRES	VALUE OF ALL BUILDINGS				Total Value Land Excluding Buildings	Total Value Land and Buildings	Changed by County Board of Equalization		
		Arable and Plow Land		Meadow and Pasture Land		Uncultivated and Wood Land			House	House	Mills	Barns and other Buildings					
		Acres	H.	Acres	H.	Acres	H.										
		Doll.	Cts.	Doll.	Cts.	Doll.	Cts.		Doll.	Doll.	Doll.	Doll.				Add	Deduct
Hager Sarah N.	99602	9		73		8		40		42		1680	200	100	1980	170	
Harris Eliz. & Casper N.	9917	6						6		46		276			276	24	
Same	9897	49		45				94		46		424	700	500	5024	436	
Harris James & Howard C. Gray	9916	8		32		49	43	89	43	45		4024	600	750	5624	406	
Same	"	6		5		38		11		47		478			478	42	
Harris Carl H.	9917			76				26		40		1040	100		1140	100	
Harris Rebecca J.	9896	16		7		44		23	44	44		1031			1031	109	
Same	13320	7		15		90		22	90	44		1008	190	120	1318	102	
Harris G. J.	9916	7		12		75		21	75	47		914			914	96	
Same	9917	17		16		50		28	50	47		1197			1197	123	
Hamer W. H.	10177			3		13	50	16	50	40		660			660	70	
Same	"					50		50		3750	1875	800		160	2835	185	
Same	12289	65		13		5	50	83	50	43		3591			3591	359	
Same	"	25				25		50		3750	1875				1875	185	
Harriman John E.	9918	32		38		20		90		32		2880	700	205	3285	285	
Harriman Rachel	7375					25		25		30		250			280	00	
Harris Fanny O.	"					25		25		50		400			450	00	
Harris Fanny O. Jaeger	"					12		12		20		20			20	00	
Hartley Della M.	12289					176		176		40		7040			7040	700	
Same	10177					24		24		40		960			960	100	
Hartley Lydia	7375					15		15		60		500		250	810	00	
Hartley Lydia F.	12289			4		20	25	24	25	35		849			849	81	
Same	"	38		39		10		87		42		3654	200	300	4154	366	
Haugh Samuel B.	9897	20		20		10		50		40		2000	400	400	2800	200	
Same	"					44		44		50		22			22	8	
Haynes Wm. S. Flora M.	10177	44		45		10		89	10	44		3920	250	400	4570	390	
Headington L. H.	9895	36	75	73		11		70	25	44		3091	450	400	3941	309	
Heenan J. T. & Hattie	9916	18		14	75			32	75	40		1310	150	100	1560	130	
Hendricks, Bonham & Co.	7375					25		25		100		100			100	10	
Hicks Maggie	"					08		08		40		40			40	00	
Hicks Margaret L.	"					48		48		120	500	150	770	10	780	10	
Hicks Thomas	"	350				3	50	3	50	300		300			300	30	
Same	"					10		10		20		20			20	00	
Same	"					100		100		100	550	100	750	10	760	10	
Hicks Tracy	"					20		20		250		250			250	30	
Hill M. W.	9916			14		14		45		60	700	190	1020	60	1080	60	
Same	"	65		20	56			85	56	40		3422	120		3542	338	
Hill Morris W.	10971	13		46		25		84		40		3360		550	3910	340	
Hinis Wesley H. & Addie B.	12289	12	45			4		16	95	42		712	300		1012	68	
Holmes F. W.	"	31		16		11	30	58	30	40		2322	200	200	2732	238	

523 70 479 63 469 05 1472 38 61245 6760 250 4875 73130 6110

Total Value as Equalized by County Board	Deduct Value Roads	Balance	Changed by State Board	Total Dup. Value as Equalized	Plat Page	TRANSFERRED TO	DATE TRANSFERRED	DUP. OF WHAT YEAR					REMARKS
								'09	'10	'11	'12	'13	
								Page	Page	Page	Page	Page	
								Doll.	Acres	Doll.	Doll.	Doll.	
2150	50	30 2120		2430	3	Edwin C. Lapradle	3/5/11					192	
300		27 1444	510	410	7								
5460	100	50 5410	2060	7470	7								
6030	100	50 5980	2270	8250	6								
520		520	200	720	6								
1240	30	20 1220	460	1680	7								
1140	40	70 1120	430	1550	6	1/2 R. to Bd. of Ed. Wash. Lwp.	11/10					192	
1420		1420	540	1960	6								
1010		1010	380	1390	6								
1320		1320	500	1820	7								
780	100	60 670	250	920	9								
3020	100	40 2980	130	4110	9								
3950	90	40 3910	1440	5400	9								
2060	100	40 2020	770	2790	9								
3570	100	50 3520	240	4860	8								
280		280	110	390	16	R. J. Haines	5/3/10					193	
450		450	170	620	15								
7740	150	60 7680	2420	10600	9								
1060		1060	400	1460	9								
810		810	310	1120	17								
930	20	10 920	350	1270	9								
4520	100	70 4450	1690	6140	9								
3000		3000	1140	4140	7								
30	01	10 20	10	30	7								
4960	130	60 4900	1860	6760	9	M. H. Dineen	4/10/10					181	
7250	200	90 7160	1580	5740	4								
1690		1690	640	2330	6	W. H. Pfeiffer	3/1/10					181	
110		110	40	150	16	Gray Eliza	8/1/11					193	
40		40	20	60	18								
780		780	300	1080	18								
330		330	130	460	17								
20		20	10	30	17								
760		760	290	1050	19								
280		280	110	390	18								
1080	75	20 1060	400	1460	6	C. W. & E. Vanmannede	7/2/10					181	
3880	100	40 3840	1460	5300	6	C. W. & E. Vanmannede	7/2/10					181	
4250	100	40 4210	1600	5810	5								
1080	25	20 1060	400	1460	9	Sarah Stumpf	1/20/10					181	
2970		2970	1130	4100	9	Peter Schuetz	10/1/11					193	

77240 820 78420 29520 108240 18.11 774 72386

IN WHOSE NAME ASSESSED	No. of Entry	No. ACRES LAND CLASSIFIED						TOTAL ACRES		Value per Acre Excluding Buildings		VALUE OF ALL BUILDINGS				Total Value Lands and Buildings		Changed by County Board of Equalization		Total Value as Equalized by County Board	Deduct Value Roads			Balance		Changed by State Board		Total Dup. Value as Equalized	Plat Page	TRANSFERRED TO	DATE TRANSFERRED	DUP. OF WHAT YEAR					REMARKS
		Arable and Plow Land		Meadow and Pasture Land		Uncultivated and Wood Land		Acres	H.	Dolls.	Cts.	Dollars	Dollars	Dollars	Dollars	Dollars	Add	Deduct	Dollars		Acres	Doll.	Dollars	Added	Deduct	Dollars	'09					'10	'11	'12	'13		
		Acres	H.	Acres	H.	Acres	H.																													Dollars	
Raul John W.	19894	36	32	22		90	44	3960	500				390	4850	400			5250	220	100	5150	1960			7110	2	✓										
Rene Abigail	10971	35	30	20	22	85	22	44	3750	250			290	4290	380			4670	45	20	4650	1770			6420	5	✓										
Rene W. H.	9896	5	12	20		17	20	46	791	350			200	1341	79			1420	45	30	1390	530			1920	19	✓										
Renwood John H.	9917	24	81	12	50	117	50	42	4935	120			100	5155	495			5650	45	50	5650	2850			7800	7	✓										
Same.	10177	17	3			15		42	630					630	60			690	60	20	600	250			910	9	✓	J. E. E. Burnside	8/10			196					
Riffs Frank	9916	2				2		44	88					88	12			100	15	7	87	30			120	6	✓										
Rhodes Lester	10945	7	13			20		35	700					700	70			770	30	20	750	290			1040	8	✓										
Phillips Willie F.	9918		15			15		40	600	400	100		400	1500	60			1660	30	20	1640	590			2130	8	✓										
Same (Guardian)	9917	17	23			40		40	1600				100	1700	160			1860	35	20	1840	700			2540	7	✓										
Phillips Willie A. Coyle & Annette	14639	6	34	5		45		42	1890					1890	190			2080	30	10	1870	780			2840	8	✓										
Phillips Ernest wife	12289					20		20	10					10	00			10		10	10	10			20	9	✓										
Phillips Ida J.	7375					25		25	50	200			100	350	10			360		360	140	500			500	17	✓										
Phouts Sarah J.	9916	2	10	8		20		40	800					800	80			880		880	330	1210			1210	6	✓										
Phouts Gm H.	"	26	21	25		47	25	40	1890					1890	190			2080		4770	790	2870			2870	6	✓										
Pike Gm F. F.	9895	24	25	57		100		42	4200	150				4350	420			4770		4350	1810	6580			6580	4	✓	J. E. J. Starnson	4/10			197					
Pike Gm Fred F.	"	18	13	4		35		40	1400					1400	140			1640	75	30	1370	570			2080	4	✓	J. E. J. Starnson	4/10			197					
Porter Cassius B.	11228	15	15			30		45	1350				300	1650	140			1790	30	20	1630	670			2440	9	✓										
Print Ira Jacob	112360		75	5	65	30	65	42	1287					1287	133			1420	40	20	1400	530			1930	9	✓	John M. Schuetzger	2/10			185					
Ruger Harley	12289	28	40	7		75		45	3375	250			300	3925	335			4260	100	50	4210	1620			5810	9	✓										
Robinson David R.	9895	25	5			30		44	1320					1320	130			1450	30	20	1430	540			1970	4	✓										
Robinson David Co. Thos. L.	9894	18	33	15	82	66	82	44	2940	250			150	3340	290			3630	90	40	3590	360			4950	2	✓										
Robinson J. T. L.	"	26	19	12		57		42	2394	300			180	2874	236			3110	150	70	3040	1160			4200	2	✓										
Robinson Lemuel	"	5	16	3		24		40	960					960	100			1060		1060	400	1460			1460	2	✓										
Same	9895	34	16			50		44	2200	300			250	2750	220			2970	75	40	2930	1110			4070	4	✓										
Rockhold L. G.	12289	26	43	19		47	43	45	2134	300			450	2884	216			3100	35	70	3030	1150			4180	9	✓										
Rogers Benj.	9897	39	40	16		95		45	4275	550			600	5425	425			5850	150	70	5780	2230			8010	7	✓										
Sell George W.	9918	64	16	25		80	25	40	3210				100	3310	320			3630	50	20	3610	370			4980	8	✓										
Sewell Calvin E.	9895	20	20			40		41	1640	300			220	2160	160			2320	100	50	2270	860			3130	4	✓										
Sewell Geo. W.	10971	60	13	10		83		40	3320	100				3420	330			3750	50	20	3730	1420			5150	5	✓										
Sewell James R.	"	20	13	10		43		38	1634	300			200	2134	166			2300	40	15	2280	870			3150	5	✓	J. C. Lander & B. B. Sewell	12/10			197					
Sewell Susanna	"			10	50	10	50	40	420					420	40			460	50	20	440	170			610	5	✓										
Shelley Angelina	17375					33		33	50	100			100	250	10			260		260	100	360			360	17	✓	Ida J. Shippa	7/10			197					
Sherwood Elbert E.	10971	95	50	27		52	104	50	42	4389	350		600	5339	441			5780	80	34	5746	2180			7920	5	✓										
Sherwood Elizabeth	17375					25		25	100	500				600	10			610		610	230	840			840	17	✓										
		61990		62970		26772		151735		64292		5870		100		5030		74992		6448		1755		1547428		81440		870		89570		30650		11220			

IN WHOSE NAME ASSESSED	No. of Entry	No. ACRES LAND CLASSIFIED						TOTAL ACRES		Value per Acre Excluding Buildings		VALUE OF ALL BUILDINGS				Total Value Land and Buildings	Changed by County Board of Equalization
		Arable and Plow Land		Meadow and Pasture Land		Uncultivated and Wood Land		Dollars	Cts.	Dollars	Dollars	Dollars	Dollars	Dollars	Add		
		Acres	H.	Acres	H.	Acres	H.									Dollars	Dollars
Sherrwood Ann E.	10971	20		57	50	4		76	50	44		3366	300		300	3966	334
Same	"			6		34		40		42		1680				1680	170
Shew Eva Magdalena	12112	19		45		6		50		42		2100	700		180	2480	210
Shitzer Alice	7375					25		25				50	250			300	10
Shitzer Jm M.	12260	20				10	65	20	65	42		1287				1287	123
Shitzer Mary A.	12289	8		10		7		25		44		1100	230		150	1480	110
Shonbriger M.	10383	37		15		30	50	82	50	42		3465	150			3615	345
Shultz John M.	10971	35		21		30		86		44		3784	450		400	4634	376
Shultz John M K.	"	45		50	50	20		115	50	45		5198	750		400	5848	524
Simpson Richard	12112	6		34				40		44		1760	700		140	2100	180
Sine Haman & Lillie B.	12281	49		16		15		80		45		3600	350		300	4250	360
Siry Frank M. & Mary A.	10945	22		17		27	56	66	56	35		2330	300		250	2880	230
Siry Jacob.	13427	10		10				20		42		840	100		200	1140	80
Same et al.	12289	28		31	40	4		63	40	44		2790				2790	280
Siry Rachel.	"			14	50			14	50	45		653	300			953	68
Smaltz Christopher	10971	30	40	10		12		52	40	40		2096				2096	204
Same	9960	19	40					19	40	44		876				876	84
Same	9960	8						8		45		360	240		180	780	40
Smith Samuel B.	7375					40		40				100	350			450	10
Same	7375					50		50				80				80	10
Smith S. B.	"	132						132				180				180	20
Same	"					18		18				40				40	60
Southwick Ely B.	"					34		34				120	650		100	870	10
Southwick Jennie	9918			58				58		44		755	750			505	25
Southwick W. T.	"	525		10				15	25	42		641	300			941	59
Spees Geo E.	9895	19		16				35		42		1470	200			1670	150
Spring Elizabeth	19896	4						4				300	200		100	600	30
Spring Elizabeth J.	"	3						3				300	150			450	30
Stahl Louise	7275	17		34	21			46	21	46		2126	800			2926	214
Stahl Louise C.	"					18		18				30				30	00
Same	"					11		11				20				30	00
Same	"					19		19				30				30	00
Stamats Harrison L.	9916	40		29				69		46		3174	220		200	3594	316
Stephenson Elizabeth J.	10971	200				250		450		42		18900	200			25019350	1890
Stevenson Elizabeth J.	12112	110		62	75	20		192	75	40		7710	300		200	8210	770
Same	10971	11				10		21		40		840	260		200	1300	80
Stimmet Dez.	9917	1		45				55	45	45		248	350			598	22
Sullivan John W.	10971	46		18		6		50		44		7200				2200	220
Sullivan John W. & Lewis M.	"	35	75	15				50	75	45		2984	750		700	2734	226

817 62516 16 48886 182264 78393 7800 3750 89943 7807

Total Value Equalized by County Board	Deduct Value Roads	Balance	Changed by State Board	Total Dup. Value as Equalized	Plat Page	TRANSFERRED TO	DATE TRANSFERRED	DUP. OF WHAT YEAR					REMARKS
								'09	'10	'11	'12	'13	
Dollars	Acres	Dollars	Dollars	Dollars				Page	Page	Page	Page	Page	
4300	2	40 4210		5810	5								
1850	50	30 1820	1600	2510	5								
3690	80	40 2650	690	3660	3	R. P. Wood to A. J. Funt. 1/10/10						85	
310		310	120	480	15								
1410	120	20 1570	520	1880	9								
1590	35	50 1460	600	2170	9								
3960	100	50 3910	1490	5400	9	W. L. F. to E. A. Miller 1/12/10 " " L. Jones - 4/27/10						186	Consideration in deeds both same so divided equally
5810	65	30 4980	890	6870	5								
6370	200	20 6250	2380	8630	5	O. L. Dr. Spangler. 3/2/11						197	
2280	170	80 2200	840	3040	3								
4610	175	80 4530	1720	6250	9	Jr. L. Cahill. 3/26/10						186	
3110	75	30 3080	1170	4250	8	Jas. King. 4/3/11						190	
1220	25	20 1200	460	1660	8	Frank Jones. 2/15/11						198	
3070	30	20 3050	1160	4210	9								
1020	65	30 990	380	1370	9								
2300	75	30 2270	860	3130	5								
460	25	20 440	360	1300	3								
820	30	20 800	300	1100	3								
460		460	180	640	17								
90		90	30	120	18								
200		200	70	270	17								
40		40	20	60	17								
880		880	330	1210	16								
530	20	10 520	200	720	8								
1000	65	30 970	370	1340	8	E. R. Southwick 8/23/10						198	
1820	85	40 1780	680	2460	4								
630		630	240	870	19								
480		480	180	660	19								
3140	65	30 3110	1180	4290	6								
30		30	10	40	17								
30		30	10	40	17								
30		30	10	40	17								
3910	110	60 3850	1460	5310	6								
21240	465	200 21040	8000	29040	5								
8980	110	50 8930	3390	12320	3								
1380	30	20 1360	520	1880	5								
620	25	20 600	230	830	7								
2420	55	30 2390	710	3300	5								
2460	175	80 2380	1090	3970	5								

2587 1200 8874 97750 1231 96421 36660 133080

Assessment of Real Property in *Washington* Township,

IN WHOSE NAME ASSESSED	No. of Entry	No. ACRES LAND CLASSIFIED						TOTAL ACRES		Value per Acre Excluding Buildings		VALUE OF ALL BUILDINGS				Total Value Lands and Buildings	Changed by County Board of Equalization	
		Arable and Plow Land		Meadow and Pasture Land		Uncultivated and Wood Land		Dollars	Cts.	Dollars	House	House	Mills	Barns and other Build'gs	Add		Deduct	
		Acres	H.	Acres	H.	Acres	H.									Dollars		Dollars
<i>State of Ohio.</i>																		
<i>Jr. M. Harris</i>	19896						75		75	50				38	2			
<i>Matthi E. Horner</i>	12360						2		42					84	6			
<i>Anna M. Nyggle</i>	17375						30		30					40	00			
<i>Fallman Margaret E.</i>	19896	30		46	69		76	69	44	3374	250		500	4124	336			
<i>Fallman Susannah</i>	7375						71		71	400				400	40			
<i>Taylor J. R. et al.</i>	19896	4					4		48	192				192	18			
<i>Temple David A.</i>	12289	10	75				35	25	43	1516				1516	154			
<i>Temple George</i>	7375						32		32	250	600	200	200	1250	30			
<i>Temple George & Ellen C.</i>	19918	34		12			46		45	2070	300		700	2470	210			
<i>Temple Rev. D.</i>	7375			18			18			200	200		100	500	20			
<i>Temple Lewis & Blanche R.</i>	19916	60		40			100		45	4500	150		350	5000	420			
<i>Temple Lewis J.</i>	10971			4	50		4	50	42	189				189	21			
<i>Same</i>	"	7		25	10		42		42	1764				1764	176			
<i>Same</i>	19916			14	25		14	25	45	641	600			1241	69			
<i>Same & Austin Earl Baker</i>	10971	11		28	3		42		42	1764	280		100	2144	176			
<i>Temple Marion</i>	19917	36		53			89		42	3738	260		180	4178	372			
<i>Thomas O. C.</i>	12289			20	50	1	21	50	32	688				688	72			
<i>Thornton Dudley E.</i>	13320	24		32	50		56	50	42	2373				2373	237			
<i>Same</i>	19916			18	75		18	75	43	806	180		400	1386	84			
<i>Thornton J. R.</i>	7375						25		25	300				300	30			
<i>Turner Lewis E.</i>	19897	34	40	24			58	40	43	2511	300		100	2911	249			
<i>Turner Mm</i>	"	10		18	71		28	71	43	1235	100		200	1535	125			
<i>Turner Mm & Anna</i>	"	36		28		6	70		45	3150	400		350	3900	320			
<i>Tussing David</i>	17895	31		23	17	50	71	50	42	3003	200		350	3553	307			
<i>Kanawdale Margaret</i>	7375						30		30	60	300			360	10			
<i>Kandemack Clarence E.</i>	12289	45		32	13		90		42	3780	500		300	4580	380			
<i>Kanawdale Robin McEtt</i>	10971	14		36			50		44	2200	200		350	2750	220			
<i>Kanawdale O. M.</i>	19917	16		35	58		51	58	44	2470	230		200	2700	230			

Total Value as Equalized by County Board	Deduct Value Roads	Balance	Changed by State Board	Total Dup. Value as Equalized	Plat Page	TRANSFERRED TO	DATE TRANSFERRED	DUP. OF WHAT YEAR					REMARKS
								'09	'10	'11	'12	'13	
								Page	Page	Page	Page	Page	
40	30	20	10	30	6								
90		90	30	120	9								
40		40	20	60	17								
4460	130	4400	1670	6070	6	<i>Jan 76 25 & 25 ac. H.S. & A. Schum</i>	4/8/11					199	
440		440	170	610	13	<i>By Prudential Society.</i>	4/9/11					199	
210	45	165	70	250	6	<i>K.A. & M. Berry & Co. V.H. Carter</i>	4/9/11					185	189
1670	45	1625	630	2250	9								
1280		1280	470	1770	17	<i>M.M. & R.M. Vannauds</i>	4/10/11					199	
2681	35	2646	1110	3670	8								
520		520	200	720	18								
5450	100	5350	2050	7400	6								
210		210	80	290	5								
1940		1940	740	2680	5								
1310	75	1235	480	1750	6								
2320	40	2280	870	3170	5								
4550	230	4320	1620	6140	7	<i>S. M. C. Lempell</i>	4/10/11					190	
760	65	695	280	1010	9	<i>Davis & Morrow</i>	4/10/11					187	189
2610		2610	970	3600	6	<i>J. M. Stennora</i>	4/10/11						
1470	30	1440	580	2000	6								
330		330	130	460	16								
3160	65	3095	1190	4320	7								
1660	45	1615	620	2260	7								
4220	165	4055	1570	5710	7								
3860	65	3795	1460	5290	4								
370		370	140	510	17								
4960	60	4900	1870	6800	9								
2970	65	2905	1120	4060	5	<i>J. & D. D. Brown</i>	4/11/11					199	
2980	75	2905	1110	4020	7	<i>J. & A. M. M. Allison</i>	4/11/11					199	

40382 51948 5313 97644 43136 5050 200 3780 52166 4344

56512 650 55160 21240 7700 1315 5651597

Assessment of Real Property in *Washington* Township,

IN WHOSE NAME ASSESSED	No. of Entry	No. ACRES LAND CLASSIFIED						TOTAL ACRES	Value per Acre Excluding Buildings	Total Value Land Excluding Buildings	VALUE OF ALL BUILDINGS					Total Value Land and Buildings	Changed by County Board of Equalization	
		Arable and Plow Land		Meadow and Pasture Land		Uncultivated and Wood Land					House	House	Mills	Barns and other Build'gs	Dollars		Add	Deduct
		Acres	H.	Acres	H.	Acres	H.				Dollars	Cts.	Dollars	Dollars				
<i>Wagle Anna</i>	<i>17375</i>			<i>25</i>		<i>25</i>		<i>40</i>					<i>40</i>	<i>00</i>				
<i>Wagner John</i>	<i>12360</i>			<i>50</i>		<i>50</i>		<i>44</i>	<i>2200</i>				<i>2200</i>	<i>220</i>				
<i>Wallace John</i>	<i>9894</i>	<i>17</i>		<i>78</i>		<i>30</i>		<i>40</i>	<i>3000</i>				<i>3000</i>	<i>300</i>				
<i>Waikens George</i>	<i>9917</i>	<i>32</i>		<i>44</i>		<i>7</i>		<i>43</i>	<i>3569</i>	<i>150</i>		<i>250</i>	<i>3969</i>	<i>361</i>				
<i>Wells A.H.</i>	<i>14639</i>	<i>25</i>		<i>20</i>		<i>10</i>		<i>45</i>	<i>2475</i>	<i>350</i>		<i>400</i>	<i>3275</i>	<i>245</i>				
<i>Wellwood Mrs</i>	<i>11897</i>	<i>35</i>				<i>5</i>		<i>44</i>	<i>1760</i>			<i>180</i>	<i>1940</i>	<i>180</i>				
<i>Same</i>	<i>"</i>			<i>40</i>				<i>44</i>	<i>1760</i>			<i>300</i>	<i>2060</i>	<i>180</i>				
<i>Same</i>	<i>12105</i>	<i>40</i>		<i>33</i>				<i>44</i>	<i>3212</i>			<i>180</i>	<i>3392</i>	<i>318</i>				
<i>Same</i>	<i>12112</i>	<i>58</i>	<i>50</i>	<i>8</i>				<i>45</i>	<i>2993</i>			<i>500</i>	<i>2993</i>	<i>297</i>				
<i>West Saml H Trustee</i>	<i>9960</i>			<i>25</i>		<i>25</i>		<i>60</i>	<i>15</i>				<i>15</i>	<i>5</i>				
<i>Whaler D. P</i>	<i>12360</i>	<i>16</i>		<i>10</i>				<i>40</i>	<i>1040</i>	<i>400</i>			<i>1240</i>	<i>100</i>				
<i>Williams Clinton</i>	<i>9960</i>	<i>14</i>	<i>87</i>	<i>34</i>		<i>21</i>		<i>40</i>	<i>2995</i>	<i>300</i>		<i>350</i>	<i>3445</i>	<i>275</i>				
<i>Williams Esther B.</i>	<i>7375</i>			<i>37</i>		<i>37</i>		<i>50</i>	<i>250</i>				<i>300</i>	<i>10</i>				
<i>Williams Lemuel</i>	<i>9960</i>	<i>30</i>		<i>8</i>		<i>38</i>		<i>40</i>	<i>1520</i>				<i>1520</i>	<i>150</i>				
<i>Williams Mattie</i>	<i>9916</i>			<i>11</i>		<i>11</i>		<i>44</i>	<i>484</i>	<i>150</i>		<i>150</i>	<i>784</i>	<i>46</i>				
<i>Williams Nancy F.</i>	<i>9960</i>	<i>15</i>		<i>15</i>		<i>30</i>		<i>40</i>	<i>1700</i>				<i>1200</i>	<i>120</i>				
<i>Williams Obadiah</i>	<i>"</i>			<i>41</i>		<i>41</i>		<i>40</i>	<i>1640</i>				<i>1640</i>	<i>160</i>				
<i>Williams Oliv E.</i>	<i>12105</i>	<i>20</i>		<i>10</i>		<i>60</i>		<i>42</i>	<i>1514</i>	<i>350</i>		<i>300</i>	<i>2164</i>	<i>156</i>				
<i>Williams Rose M. & Sarah</i>	<i>9960</i>	<i>10</i>	<i>35</i>			<i>10</i>		<i>42</i>	<i>435</i>				<i>435</i>	<i>45</i>				
<i>Williams Thos G.</i>	<i>"</i>	<i>53</i>		<i>18</i>		<i>20</i>		<i>38</i>	<i>3460</i>	<i>350</i>		<i>250</i>	<i>4060</i>	<i>350</i>				
<i>Williams Thos J.</i>	<i>12289</i>	<i>36</i>		<i>18</i>		<i>16</i>		<i>43</i>	<i>3010</i>	<i>400</i>			<i>3410</i>	<i>300</i>				
<i>Williamson W. C.</i>	<i>"</i>	<i>52</i>	<i>25</i>	<i>15</i>		<i>18</i>		<i>43</i>	<i>3666</i>			<i>500</i>	<i>4166</i>	<i>364</i>				
<i>Same</i>	<i>"</i>																	
<i>Wilson James L.</i>	<i>9893</i>	<i>17</i>		<i>22</i>	<i>75</i>	<i>39</i>		<i>42</i>	<i>1670</i>	<i>300</i>		<i>300</i>	<i>2270</i>	<i>170</i>				
<i>Wilson Mary F.</i>	<i>12105</i>	<i>72</i>		<i>38</i>		<i>25</i>		<i>44</i>	<i>5940</i>	<i>450</i>		<i>360</i>	<i>6750</i>	<i>590</i>				
<i>Wilson Susannah</i>	<i>9893</i>	<i>10</i>		<i>"</i>		<i>10</i>		<i>42</i>	<i>420</i>	<i>210</i>			<i>630</i>	<i>40</i>				
<i>Winnier John R.</i>	<i>9915</i>	<i>30</i>		<i>23</i>		<i>10</i>		<i>42</i>	<i>2676</i>				<i>2676</i>	<i>264</i>				
<i>Wood James</i>	<i>12112</i>	<i>20</i>		<i>18</i>	<i>60</i>	<i>38</i>		<i>44</i>	<i>1698</i>	<i>780</i>			<i>1978</i>	<i>172</i>				
<i>Wright Charles</i>	<i>7375</i>			<i>25</i>		<i>25</i>		<i>30</i>	<i>200</i>				<i>230</i>	<i>00</i>				
<i>Wright Charley</i>	<i>"</i>			<i>20</i>		<i>20</i>		<i>30</i>	<i>30</i>				<i>30</i>	<i>00</i>				
<i>Wright Malin</i>	<i>9897</i>	<i>40</i>		<i>10</i>		<i>50</i>		<i>45</i>	<i>2250</i>				<i>2250</i>	<i>230</i>				
<i>Same</i>	<i>"</i>	<i>33</i>	<i>50</i>	<i>14</i>		<i>47</i>		<i>40</i>	<i>7090</i>				<i>2090</i>	<i>210</i>				
<i>Wright S. L.</i>	<i>12112</i>	<i>34</i>	<i>50</i>	<i>28</i>		<i>62</i>		<i>44</i>	<i>2750</i>	<i>220</i>		<i>250</i>	<i>3220</i>	<i>280</i>				
<i>Wynn J. & Ida F.</i>	<i>9917</i>	<i>40</i>		<i>30</i>		<i>30</i>		<i>35</i>	<i>3500</i>	<i>300</i>		<i>280</i>	<i>4080</i>	<i>350</i>				
<i>Washington Adaline</i>	<i>9917</i>	<i>2</i>		<i>11</i>	<i>80</i>	<i>13</i>		<i>42</i>	<i>580</i>	<i>200</i>			<i>780</i>	<i>60</i>				
<i>Washington Chas G.</i>	<i>"</i>			<i>10</i>		<i>10</i>		<i>42</i>	<i>420</i>				<i>420</i>	<i>40</i>				
<i>Same</i>	<i>"</i>	<i>11</i>		<i>19</i>		<i>30</i>		<i>42</i>	<i>1260</i>	<i>200</i>		<i>150</i>	<i>1610</i>	<i>130</i>				

76497 529 15 298 40 1592 52 67122 4860 4200 76182

Total Value as Equalized by County Board	Deduct Value Roads	Balance	Changed by State Board	Total Dup. Value as Equalized	Plat Page	TRANSFERRED TO	DATE TRANSFERRED	DUP. OF WHAT YEAR					REMARKS	
								'09	'10	'11	'12	'13		
								Page	Page	Page	Page	Page		
<i>40</i>		<i>40</i>	<i>20</i>	<i>60</i>	<i>17</i>	<i>Forfeited</i>	<i>11/8/10</i>						<i>117</i>	
<i>420</i>	<i>35</i>	<i>385</i>	<i>410</i>	<i>3310</i>	<i>✓</i>									
<i>3300</i>		<i>3300</i>	<i>250</i>	<i>4550</i>	<i>2</i>	<i>AND LOAN ASSOCIATION.</i>								
<i>4330</i>	<i>240</i>	<i>4090</i>	<i>1600</i>	<i>5690</i>	<i>✓</i>									
<i>3470</i>	<i>55</i>	<i>3415</i>	<i>1310</i>	<i>4705</i>	<i>✓</i>									
<i>2120</i>	<i>55</i>	<i>2065</i>	<i>790</i>	<i>2855</i>	<i>✓</i>									
<i>2240</i>	<i>50</i>	<i>2190</i>	<i>840</i>	<i>3030</i>	<i>✓</i>									
<i>3710</i>	<i>705</i>	<i>3005</i>	<i>370</i>	<i>4375</i>	<i>2</i>									
<i>3290</i>	<i>85</i>	<i>3175</i>	<i>1240</i>	<i>4415</i>	<i>3</i>									
<i>20</i>	<i>10</i>	<i>10</i>	<i>10</i>	<i>20</i>	<i>3</i>									
<i>1340</i>	<i>30</i>	<i>1310</i>	<i>500</i>	<i>1810</i>	<i>✓</i>									
<i>3720</i>	<i>120</i>	<i>3600</i>	<i>1310</i>	<i>5050</i>	<i>3</i>									
<i>310</i>		<i>310</i>	<i>120</i>	<i>430</i>	<i>15</i>									
<i>1670</i>		<i>1670</i>	<i>630</i>	<i>2300</i>	<i>3</i>									
<i>830</i>	<i>60</i>	<i>770</i>	<i>320</i>	<i>1100</i>	<i>6</i>	<i>To K. M. Entsch</i>	<i>7/11</i>						<i>200</i>	
<i>1320</i>		<i>1320</i>	<i>500</i>	<i>1820</i>	<i>3</i>									
<i>1800</i>		<i>1800</i>	<i>680</i>	<i>2480</i>	<i>3</i>	<i>To E. Williams</i>	<i>4/10</i>						<i>200</i>	
<i>2320</i>	<i>40</i>	<i>2280</i>	<i>870</i>	<i>3150</i>	<i>2</i>									
<i>480</i>	<i>75</i>	<i>405</i>	<i>170</i>	<i>610</i>	<i>3</i>									
<i>4410</i>	<i>90</i>	<i>4320</i>	<i>1600</i>	<i>6030</i>	<i>3</i>									
<i>3710</i>	<i>40</i>	<i>3670</i>	<i>1400</i>	<i>5070</i>	<i>✓</i>	<i>John W. Strahm</i>	<i>8/11</i>						<i>200</i>	
<i>4530</i>	<i>145</i>	<i>4385</i>	<i>1690</i>	<i>6075</i>	<i>✓</i>									
<i>2440</i>	<i>40</i>	<i>2400</i>	<i>920</i>	<i>3320</i>	<i>2</i>	<i>L. D. Wilson</i>	<i>9/10</i>						<i>200</i>	
<i>7340</i>	<i>120</i>	<i>7220</i>	<i>2770</i>	<i>10050</i>	<i>2</i>									
<i>670</i>		<i>670</i>	<i>250</i>	<i>920</i>	<i>2</i>	<i>L. D. Wilson</i>	<i>9/10</i>						<i>200</i>	
<i>2410</i>	<i>25</i>	<i>2385</i>	<i>1090</i>	<i>3475</i>	<i>2</i>									
<i>2150</i>	<i>50</i>	<i>2100</i>	<i>810</i>	<i>2910</i>	<i>3</i>	<i>John R. Corley</i>	<i>12/10</i>						<i>188</i>	
<i>230</i>		<i>230</i>	<i>90</i>	<i>320</i>	<i>16</i>									
<i>30</i>		<i>30</i>	<i>10</i>	<i>40</i>	<i>16</i>									
<i>2450</i>		<i>2450</i>	<i>140</i>	<i>3590</i>	<i>✓</i>									
<i>4300</i>	<i>30</i>	<i>4270</i>	<i>870</i>	<i>5140</i>	<i>✓</i>									
<i>3500</i>	<i>100</i>	<i>3400</i>	<i>1310</i>	<i>4710</i>	<i>3</i>									
<i>4430</i>	<i>200</i>	<i>4230</i>	<i>1660</i>	<i>6020</i>	<i>✓</i>									
<i>840</i>	<i>40</i>	<i>800</i>	<i>310</i>	<i>1110</i>	<i>✓</i>									
<i>460</i>	<i>25</i>	<i>435</i>	<i>170</i>	<i>610</i>	<i>✓</i>									
<i>1740</i>	<i>100</i>	<i>1640</i>	<i>640</i>	<i>2330</i>	<i>✓</i>									

29-Nov-1915
140.


82900 1030 81870 31090 112960

IN WHOSE NAME ASSESSED	No. of Entry	No. ACRES LAND CLASSIFIED						TOTAL ACRES		Value per Acre Excluding Buildings	Total Value Land Excluding Buildings	VALUE OF ALL BUILDINGS				Total Value Lands and Buildings	Changed by County Board of Equalization		Total Value as Equalized by County Board	Deduct Value Roads	Balance	Changed by State Board	Total Dup. Value as Equalized	Plat Page	TRANSFERRED TO	DATE TRANSFERRED	DUP. OF WHAT YEAR					REMARKS
		Arable and Plow Land		Meadow and Pasture Land		Uncultivated and Wood Land		House	House			Mills	Barns and other Build'gs	Add	Deduct		'09	'10									'11	'12	'13			
		Acres	H.	Acres	H.	Acres	H.																							Dollars	Dollars	
<i>School Properties in Washington Twp.</i>																																
Subdivision No 1 Miller School	9917							50		500					550																	
" 2 Byhala "	9896							70		2000					2070																	
" 3 Birds "	12105							50		500					550																	
" 4 Trills "	9896							50		500					550																	
" 5 Orkla "	9918							50		600					650																	
" 6 Widdener "	10042							40		500					540																	
" 7 Outenual "	9897																															
" 8 Sherwood "	10971							50		400					450																	
" 9 Williams "	12112							50		600					650																	
" 10 Stevan "	12360							50		600					650																	
<i>Church Properties in Washington Twp.</i>																																
Byhala M.E. Church	7375							50		100	2800				2900																	
Traces "	7375							75		100	2400				2500																	
Trice Chapel M.P.	9918							100		120	1400				1520																	
Park Creek Friends	9960							80		75	700				775																	
Birds Baptist	12105							100		90	900				990																	
<i> Cemeteries in Washington Twp.</i>																																
Burial Ground	13427							50		80				80																		
Byhala Cemetery	9916							6		600				600																		
Park Creek Cemetery	9960							50		60				60																		
Trice Chapel										75	700				775																	
Aggregate amount of all mortgages reported for tax																																
Board of Education M.P.																																

Restored to 1936 Duplicate & added to Abigail Pence 85.22 acre tract see deed.

\$115844

920



240

**WASHINGTON TP.
UNION COUNTY
1910**